# Geographic Information Systems "GIS"

## "Geography Matters"

# Think about "Geography"

What is Geography
 The 3 "W's" of Geography

 What is where
 Why is it there
 Why do I care

# Data - Data - Data We all 'got data'

Location Data

How Many – What Kind – Where

Scale of Data

Local to Global

Data Presentation

Words, Charts, Graphs, Tables, or Maps

Exploring data using GIS turns data into information into knowledge

# Geographic Information Systems *A Definition of GIS*

GIS is a *System* of computer software, hardware and data, and personnel to help manipulate, analyze and present information that is tied to a spatial location –

- *spatial location* usually a geographic location
- *information* visualization of analysis of data
- system linking software, hardware, data
- personnel a thinking explorer who is key to the power of GIS

## What is Not GIS ?

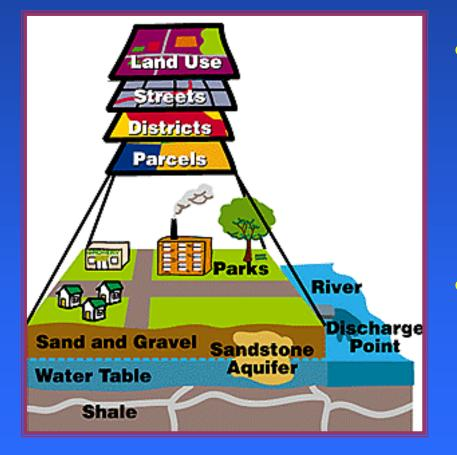
- GPS Global Positioning System
- A static map paper or digital
  - Maps are often a "product" of a GIS
  - A way to visualize the *analysis*
- A software package

# **Spatial Data**

 Estimates are that 80% of all data has a *spatial* component

 Data from most sciences can be analyzed "spatially"

# What is GIS ?



#### A method to

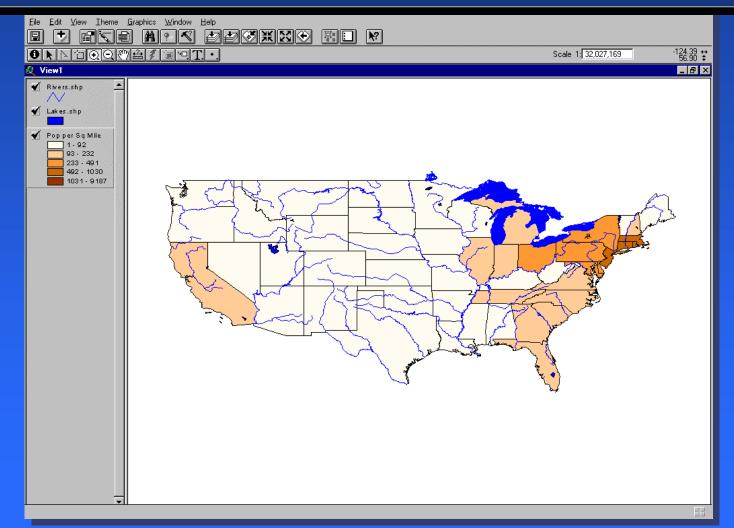
*visualize, manipulate, analyze, and display spatial data* 

• "Smart Maps" linking a database to the map

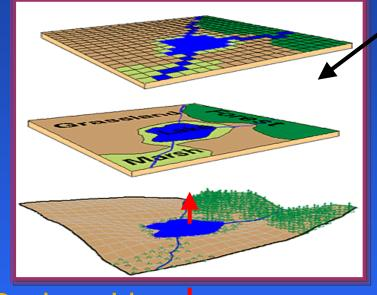
### Database "Not Easy to Interpret"

🔍 Attributes of States.shp															8
Shape	Anaa	State_name	State_fips	Sub_region	State_abbi	Fap1990	Pop1997	Pop9Q_sqm	Households	Males	Females	White	Ellack:	Ameri_es	A;
<sup>o</sup> olygon	67286.878	Washington	53	Pacific	WA	4866692	5604260	72	1872431	2413747	2452945	4308937	149801	81483	2
Polygon	147236.028	Montana	30	Mtn	MT	799065	888723	5	306163	395769	403296	741111	2381	47679	
Polygon	32161.664	Maine	23	NEng	ME	1227928	1244828	38	465312	597850	630078	1208360	5138	5998	
Polygon	70810.153	North Dakota	38	W N Cen	ND	638800	644782	9	240878	318201	320599	604142	3524	25917	
Polygon	77193.624	South Dakota	46	W N Cen	SD	696004	736549	9	259034	342498	353506	637515	3258	50575	
Polygon	97799.492	Wyoming	56	Mtn	WY	453588	484529	5	168839	227007	226581	427061	3606	9479	
Polygon	56088.066	Wisconsin	55	E N Cen	WI	4891769	5189399	87	1822118	2392935	2498834	4512523	244539	39387	
Polygon	83340.595	Idaho	16	Mtn	ID	1006749	1210819	12	360723	500956	505793	950451	3370	13780	
Polygon	9603.218	Vermont	50	NEng	VT	562758	591659	59	210650	275492	287266	555088	1951	1696	
Polygon	84517.465	Minnesota	27	W N Cen	MN	4375099	4690847	52	1647853	2145183	2229916	4130395	94944	49909	
Polygon	97070.748	Oregon	41	Pacific	OR	2842321	3245429	29	1103313	1397073	1445248	2636787	46178	38496	
olygon	9259.514	New Hampshire	33	N Eng	NH	1109252	1171443	120	411186	543544	565708	1087433	7198	2134	
Polygon	56257.220	lowa	19	W N Cen	IA	2776755	2859263	49	1064325	1344802	1431953	2683090	48090	7349	
Polygon	8172.482	Massachusetts	25	N Eng	MA	6016425	6106984	736	2247110	2888745	3127680	5405374	300130	12241	1
Polygon	77328.337	Nebraska	31	W N Cen	NE	1578385	1660613	20	602363	769439	808946	1480558	57404	12410	
Polygon	48560.579		36	Mid Atl	NY	17990455	18177296	370	6639322	8625673	9364782	13385255	2859055	62651	6
olygon	45359.239	Pennsylvania	42	Mid Atl	PA	11881643	12051902	262	4495966	5694265	6187378	10520201	1089795	14733	1
Polygon	4976.434	Connecticut	09	N Eng	CT	3287116	3277113	661	1230479	1592873	1694243	2859353	274269	6654	
Polygon	1044.850	Rhode Island	44	N Eng	RI	1003464	988370	960	377977	481496	521968	917375	38861	4071	
Polygon	7507.302	New Jersey	34	Mid Atl	NJ	7730188	8018326	1030	2794711	3735685	3994503	6130465	1036825	14970	2
Polygon	36399.515	Indiana	18	E N Cen	IN	5544159	5874844	152	2065355	2688281	2855878	5020700	432092	12720	
Polygon	110667.293	Nevada	32	Mtn	NV	1201833	1652983	11	466297	611880	589953	1012695	78771	19637	
Polygon	84870.185	Utah	49	Mtn	UT	1722850	2034167	20	537273	855759	867091	1615845	11576	24283	
Polygon	157774.187	California	06	Pacific	CA	29760021	32197302	189	10381206	14897627	14862394	20524327	2208801	242164	28
Polygon	41192.862	Ohio	39	E N Cen	OH	10847115	11202691	263	4087546	5226340	5620775	9521756	1154826	20358	
olygon	56297.954	Illinois	17	E N Cen	IL	11430602	11890919	203	4202240	5552233	5878369	8952978	1694273	21836	2
Polygon	66.063	District of Columbia	11	S Atl	DC	606900	535027	9187	249634	282970	323930	179667	399604	1466	
Polygon	2054.506	Delaware	10	S Atl	DE	666168	731218	324	247497	322968	343200	535094	112460	2019	
Polygon	24228.213	West Virginia	54	S Atl	WV	1793477	1828832	74	688557	861536	931941	1725523	56295	2458	
Polygon	9739.753	Maryland	24	S Atl	MD	4781468	5100839	491	1748991	2318671	2462797	3393964	1189899	12972	1
Polygon	104099.108	Colorado	08	Mtn	CO	3294394	3885615	32	1282489	1631295	1663099	2905474	133146	27776	
Polygon	40318.777	Kentucky	21	E S Cen	KY	3685296	3906565	91	1379782	1785235	1900061	3391832	262907	5769	
Polygon	82195.436	Kansas	20	W N Cen	KS	2477574	2582933	30	944726	1214645	1262929	2231986	143076	21965	
Polygon	39819.194	Virginia	51	S Atl	VA	6187358	6728895	155	2291830	3033974	3153384	4791739	1162994	15282	1
Polygon	69831.624	Missouri	29	W N Cen	МО	5117073	5387753	73	1961206	2464315	2652758	4486228	548208	19835	
olygon	113711.522	Arizona	04	Mtn	AZ	3665228	4528866	32	1368843	1810691	1854537	2963186	110524	203527	
olygon	70002.392	Oklahoma	40	W S Cen	OK	3145585	3318622	45	1206135	1530819	1614766	2583512	233801	252420	
Polygon	49046.813	North Carolina	37	S Atl	NC	6628637	7411239	135	2517026	3214290	3414347	5008491	1456323	80155	N PROST

#### Visualization "Worth a Thousand Words"

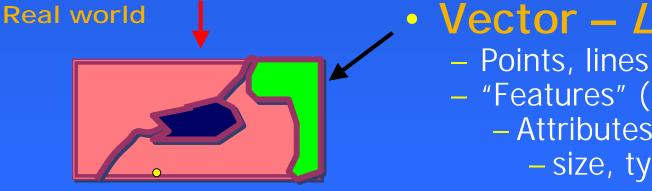


#### Two Ways to Input and Visualize Data The World in GIS



#### Raster – *Grid*

- "pixels"
- a location and value
- Satellite images and aerial photos are already in this format

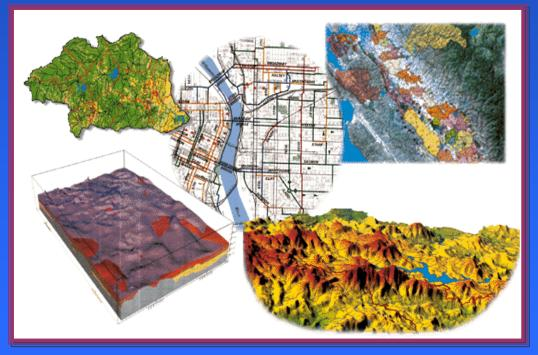


#### Vector – Linear

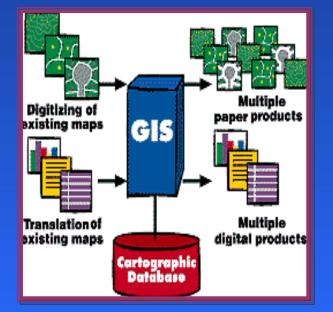
- Points, lines & polygons - "Features" (house, lake, etc.) - Attributes - size, type, length, etc.

# Combining Data From Many Sources





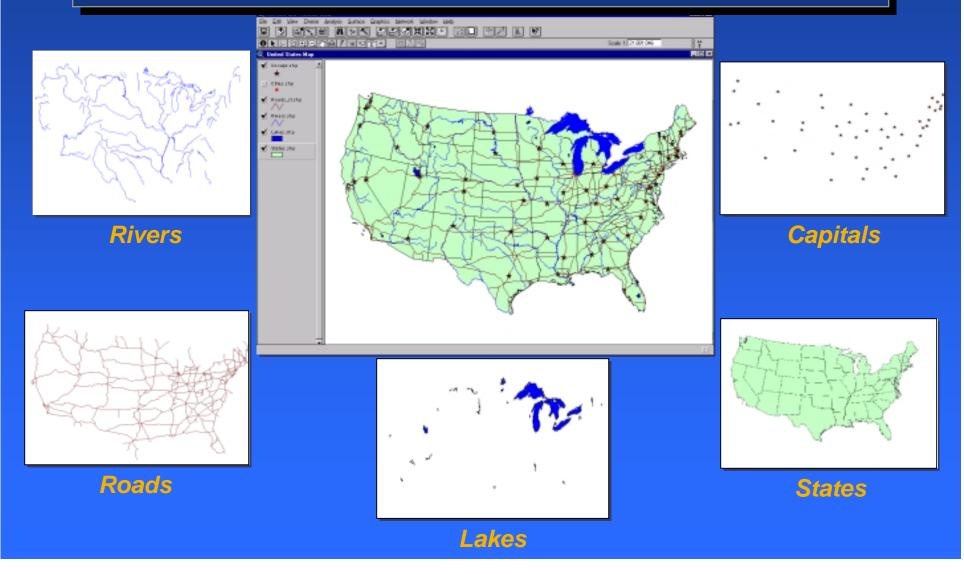
# **Data For GIS Applications**



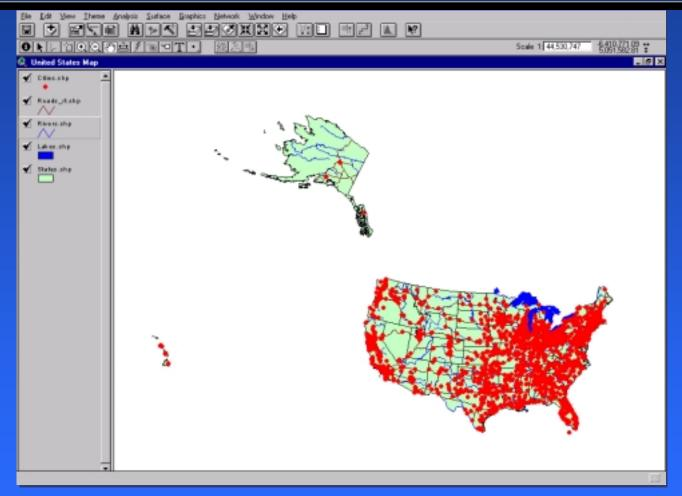
- Digitized and Scanned Maps
  - purchased, donated, free (Internet)
  - created by user
- Data Bases Tables of data
  - GPS Global Positioning System – accurate locations
- Field Sampling of Attributes
- Remote Sensing & Aerial Photography

# Five Data Layers

#### "Alike" Features

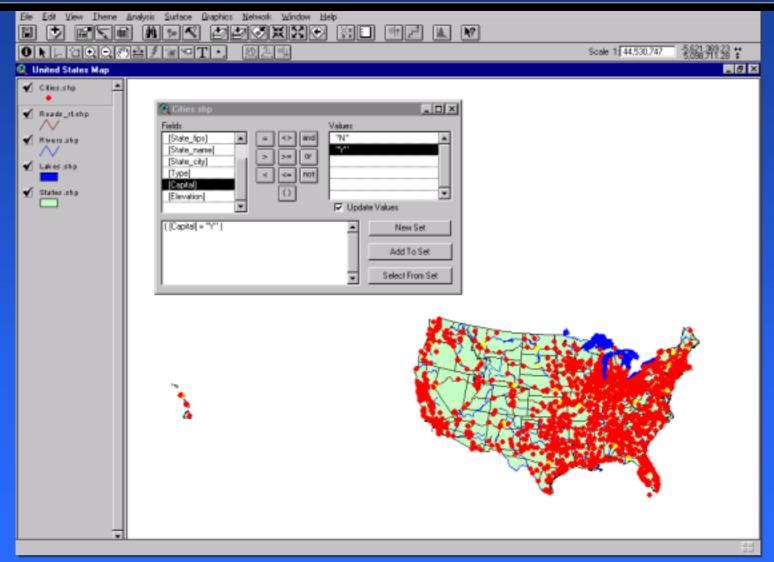


## **Turning Data Into Information**

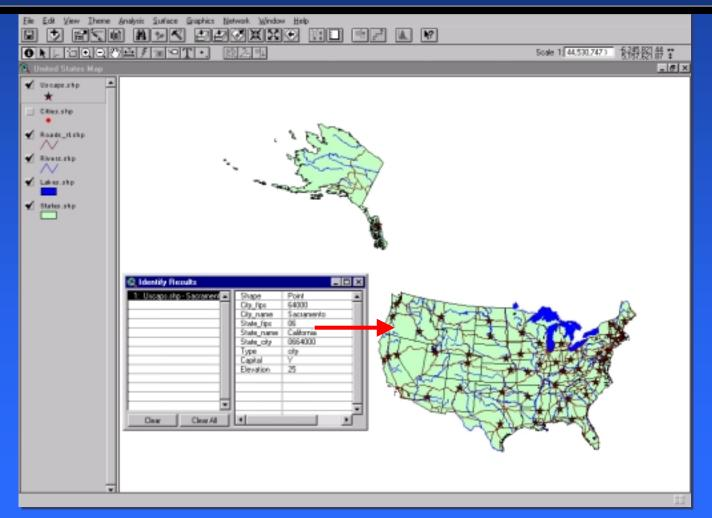


"Spatial Analysis" – not just a map

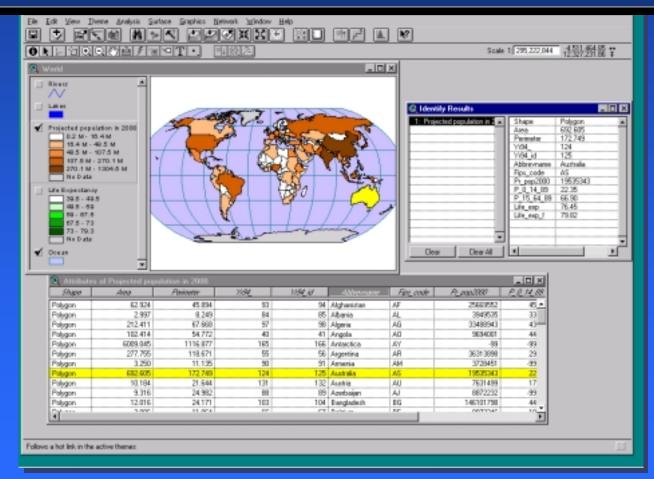
### **Asking A Question – Interaction**



### Maps and Database are "Interactive"



#### Multiple Databases can be Linked and Related

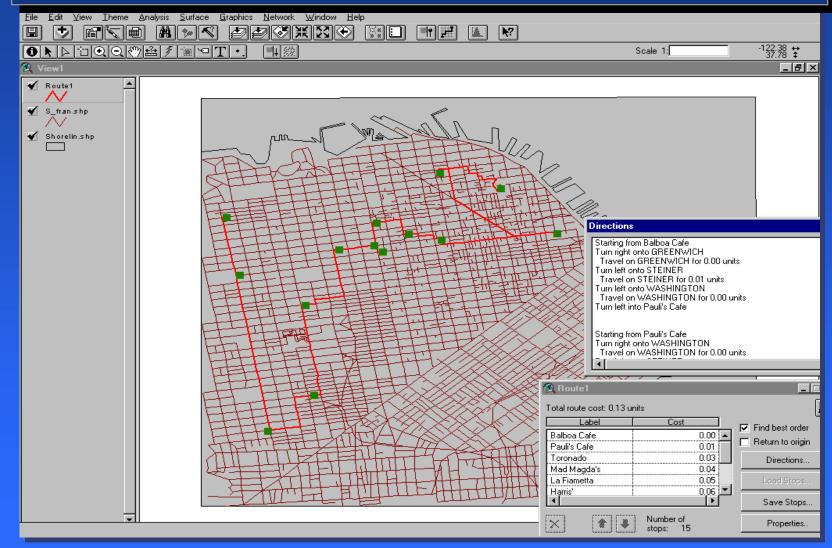


# Some Ways GIS is Used

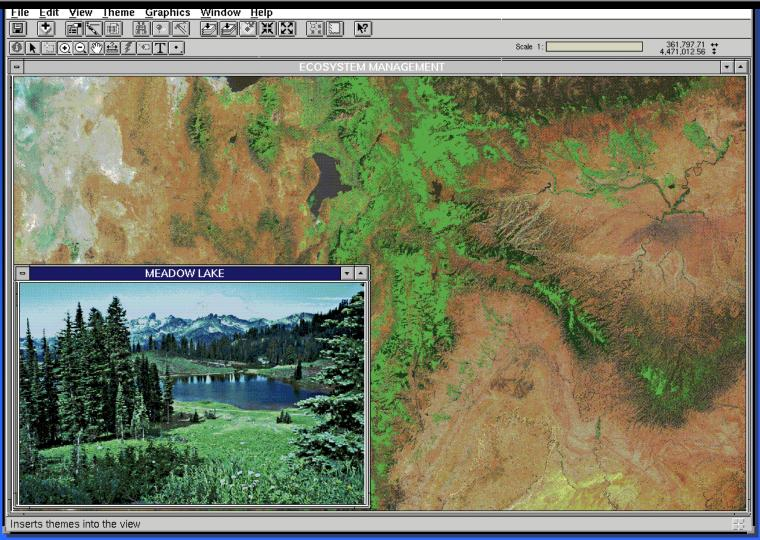
- Emergency Services Fire & Police
- Environmental Monitoring & Modeling
- Business Site Location, Delivery Systems
- Industry Transportation, Communication, Mining, Pipelines, Healthcare
- Government Local, State, Federal, Military
- Education Research, Teaching Tool, Administration

Wherever Spatial Data Analysis is Needed

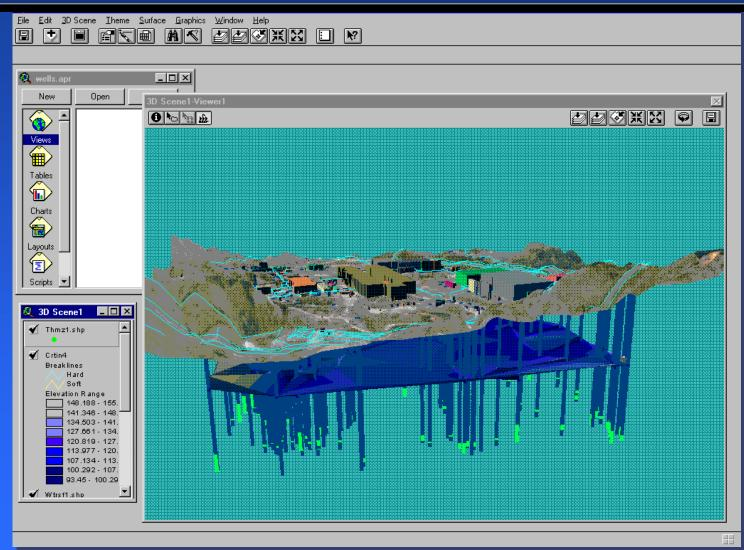
### **Network Solutions**



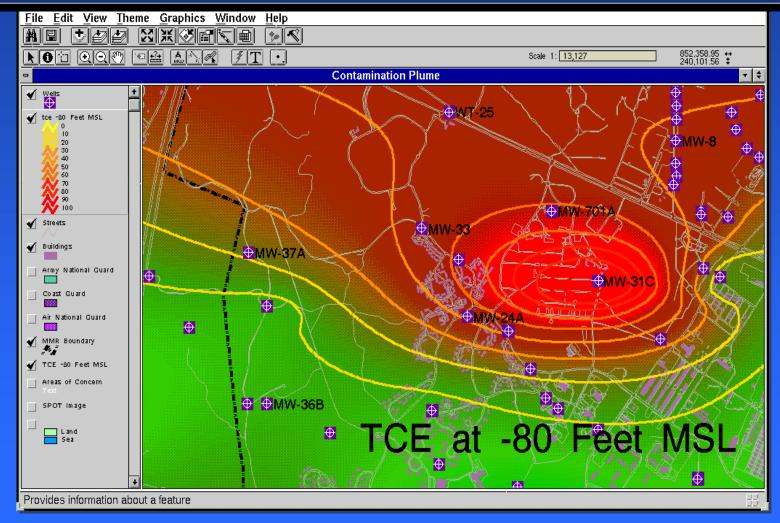
# **Ecosystem Management**



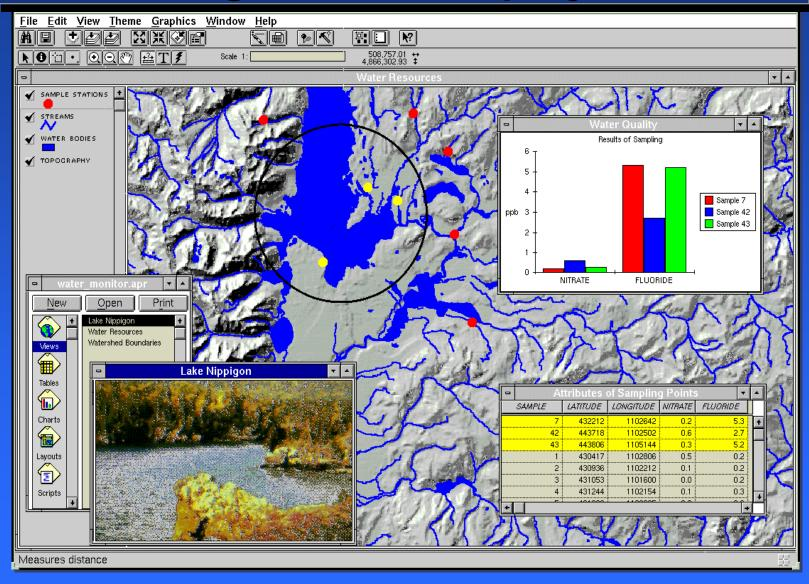
### **3D Mine with Well Data**



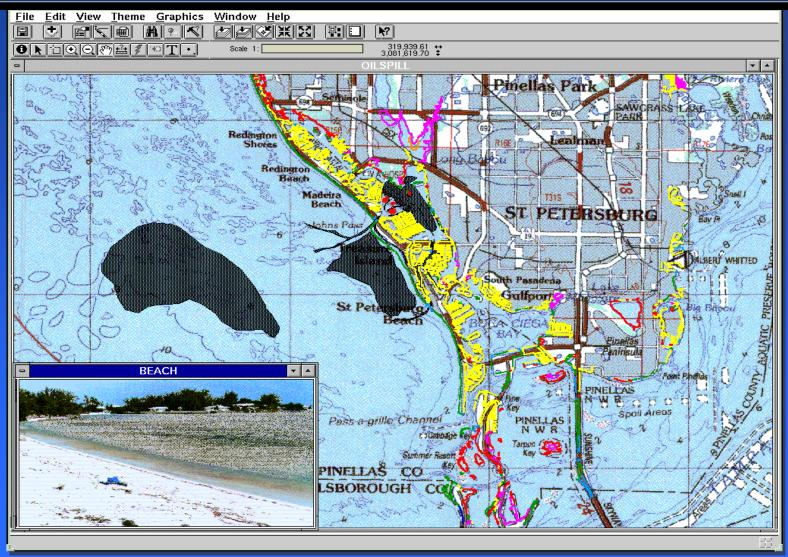
## Environmental Monitoring Toxic Plume



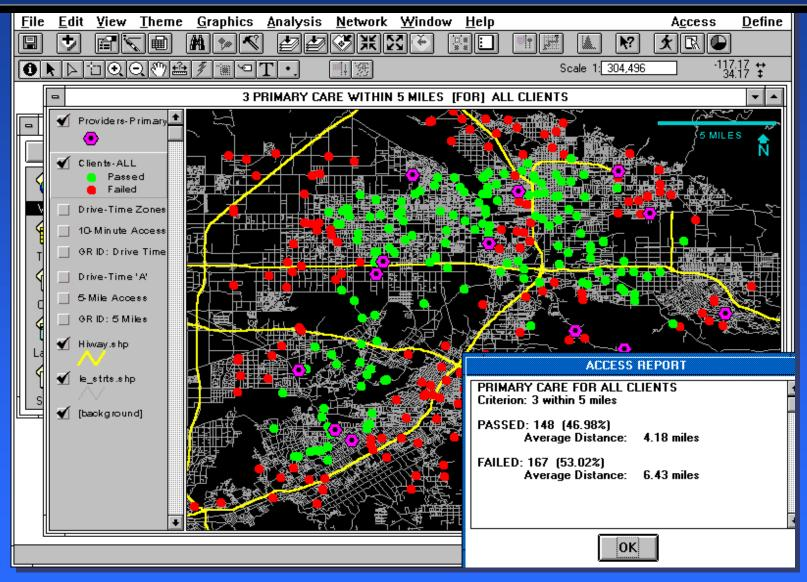
#### **Combining Various Display Methods**



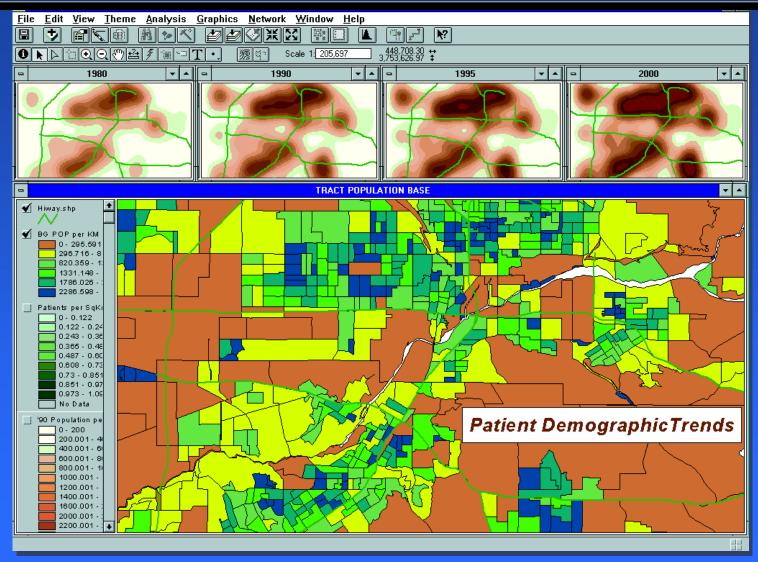
## **Oil Spill and Contamination**



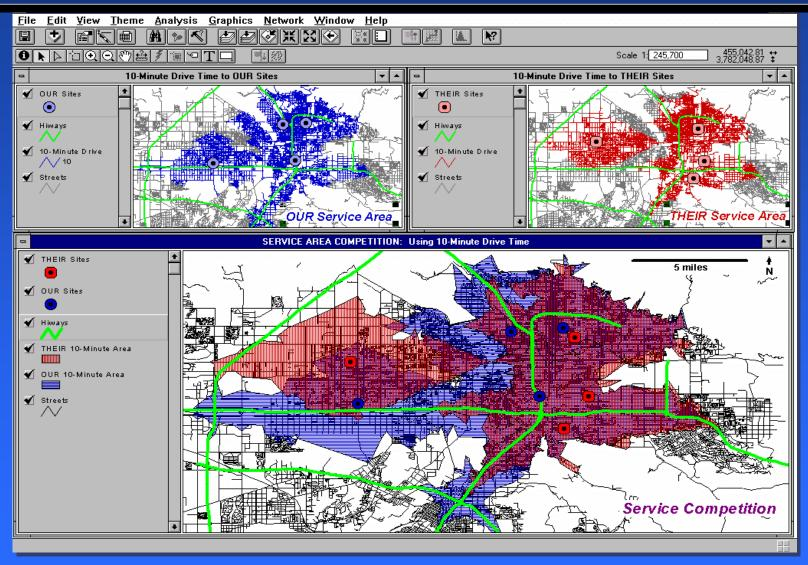
#### **Site Location and Client Distance**



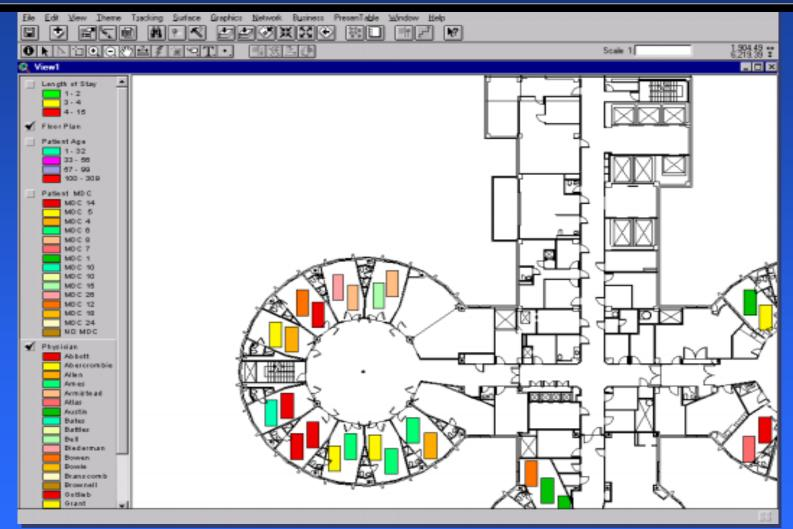
## **Modeling of Future Trends**



### **Clusters and Comparison of Data**



#### Loma Linda Hospital Facilities



# **GIS on the Internet**

Olympics

— <u>http://citymap.cityofsydney.nsw.gov.au/</u>

- National Geographic Map Machine
  - http://www.nationalgeographic.com/maps.index.html
- Find a Home <u>http://www.realtor.com</u>
- ATM Locator <u>http://www.visa.com</u>
- Store Locator <u>http://www.godiva.com</u>
- GISInfo <u>http://www.gis.com</u>